# Welcome

## Sahalee Way Corridor Improvements Public Meeting

April 24, 2024

More Information





Jed Ireland Senior Project Engineer jireland@sammaish.us (425) 295-0563







Scan the QR CODE to visit our website

## Project Overview

The City of Sammamish is developing potential design alternatives for roadway and non-motorized facility improvements along 228th Avenue NE/Sahalee Way NE between NE 8th Street/NE Inglewood Hill Road and State Route (SR) 202.

### **Benefits**



**Increased safety** for bikes, transit riders, and pedestrians



**Roadway upgrades,** potentially including paving improvements



Promotes equitable transportation options for those without access to a personal vehicle



#### **Improved connections**

to regional trails/amenities, State Route 202, the Sammamish city center, and future light rail transit service in Redmond



Aligns with Sammamish's climate goals, which aim to close the nonmotorized infrastructure gap between Sammamish and Redmond and reduce single-occupancy vehicle usage

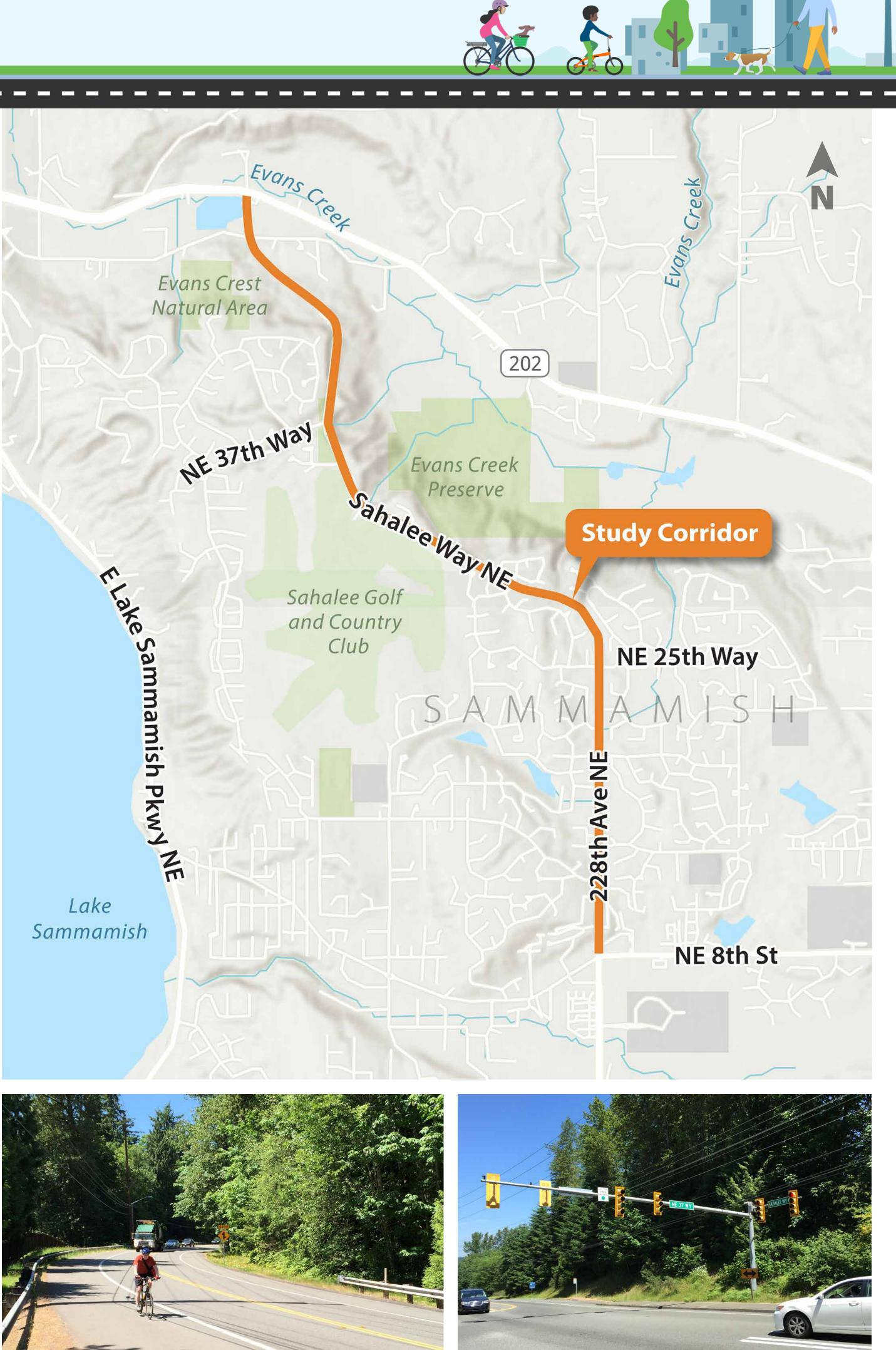
### **Purpose and Need**

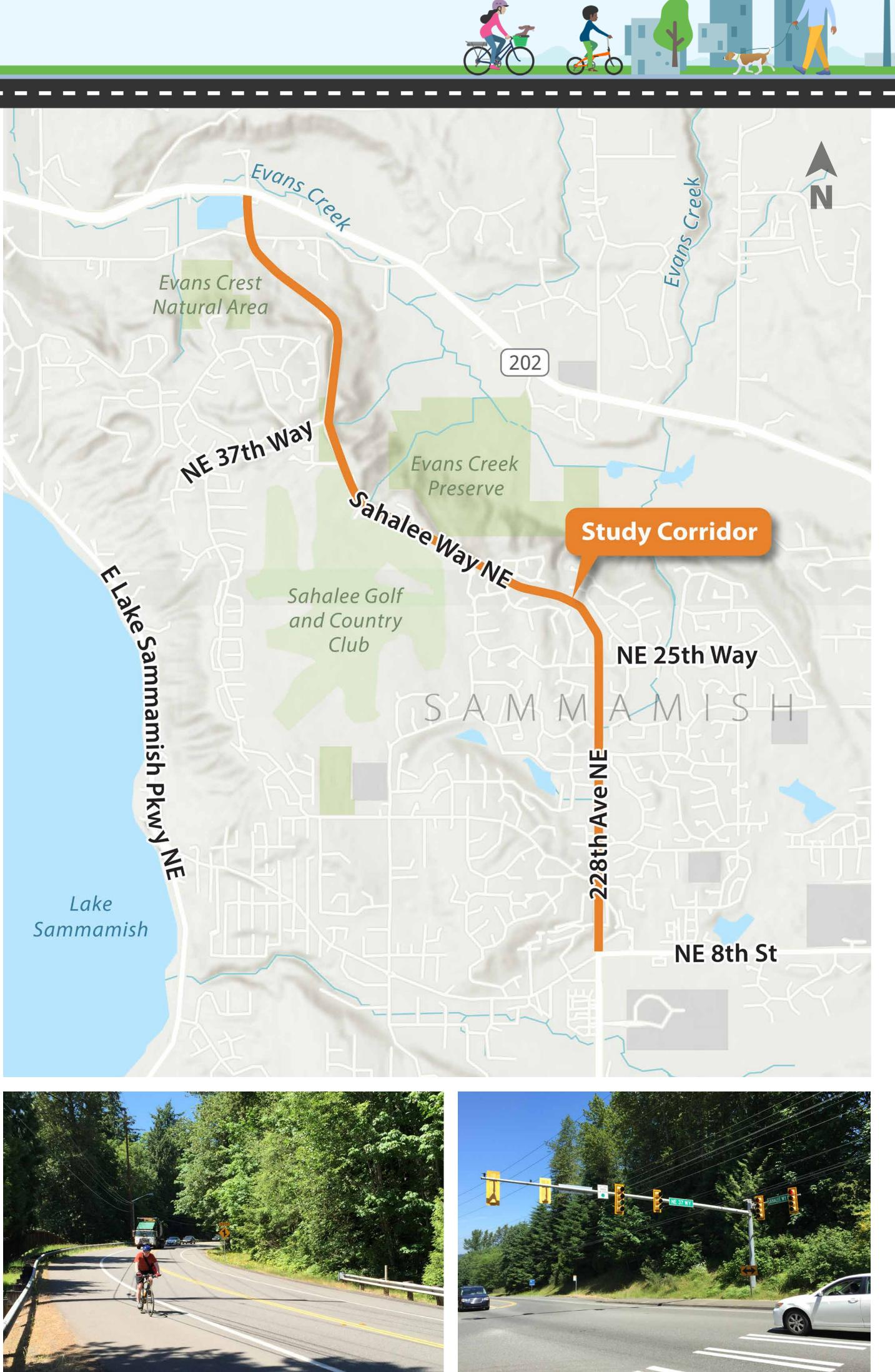
**Purpose:** To establish the near- and long-term vision for the 228th Avenue NE/ Sahalee Way NE corridor that is beneficial, actionable, and supported by the Council and public.

**Need:** Improve 228th Avenue NE/Sahalee Way NE to safely accommodate pedestrians, bicyclists, and transit users in Sammamish through changes to the intersections and corridor between NE 8th Street/NE Inglewood Hill Road and the north city limit.

#### Sahalee Way Corridor Improvements







## **Project Schedule**

### The project began in early 2024 and is expected to conclude in 2025. Your input is important and will help shape the final plan. The schedule below includes the major milestones and opportunities to provide your feedback throughout the project.

	2024								2025											
	Jan	Feb	Mar	Apr	May	Jun	Jul	Aug	Sep	Oct	Nov	Dec	Jan	Feb	Mar	Apr	May	Jun	Jul	Aug
PUBLIC OUTREACH AND ENGAGEMENT																				
Council Briefings																				
Public Meetings and Online Survey																				
ALTERNATIVE DEVELOPMENT																				
Alternatives development/analysis																				
Select preferred alternative																				
Draft corridor plan																				
Finalize corridor plan																				

#### Sahalee Way Corridor Improvements

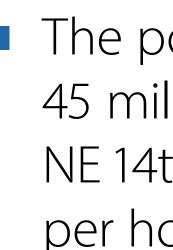


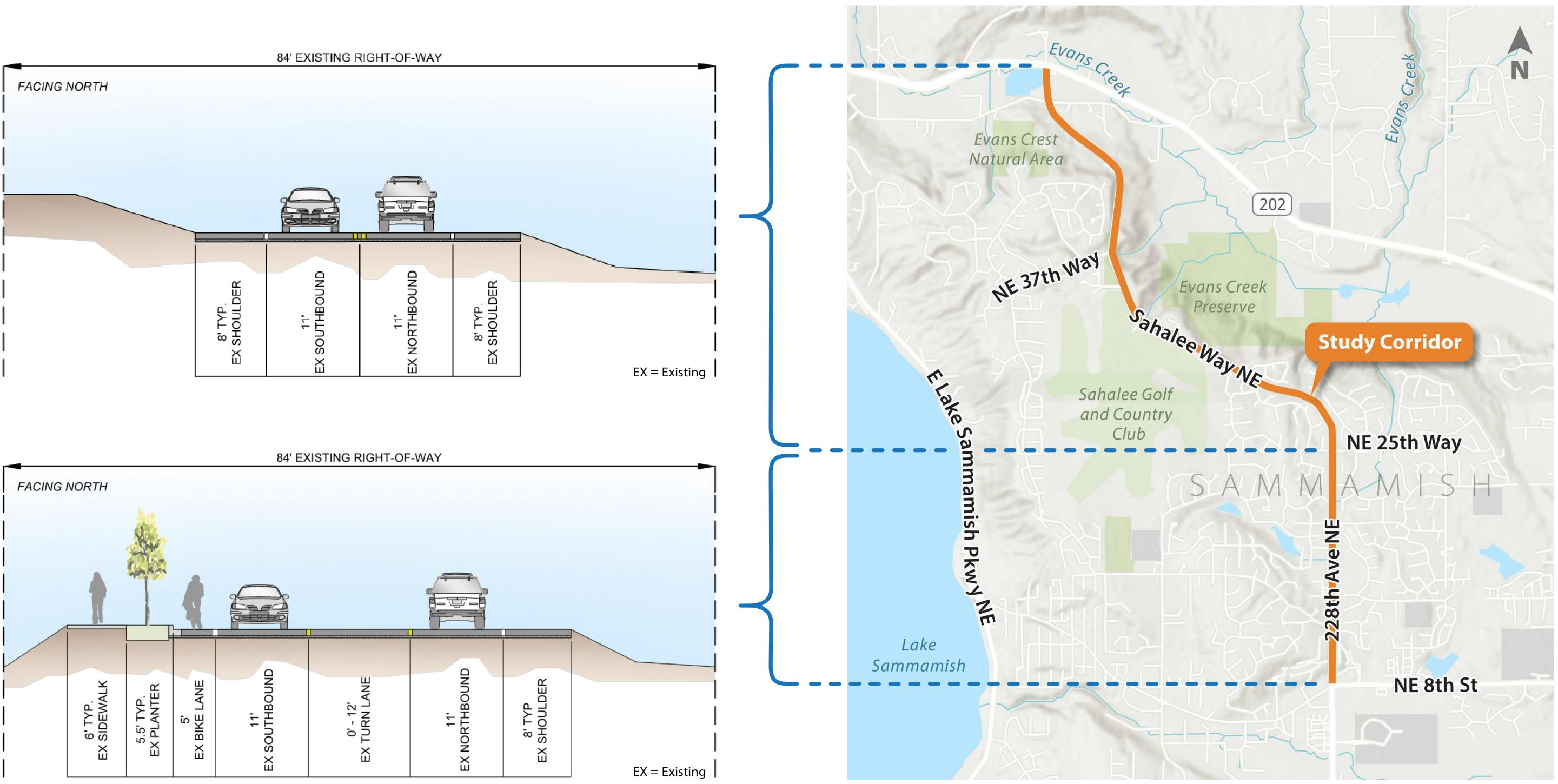


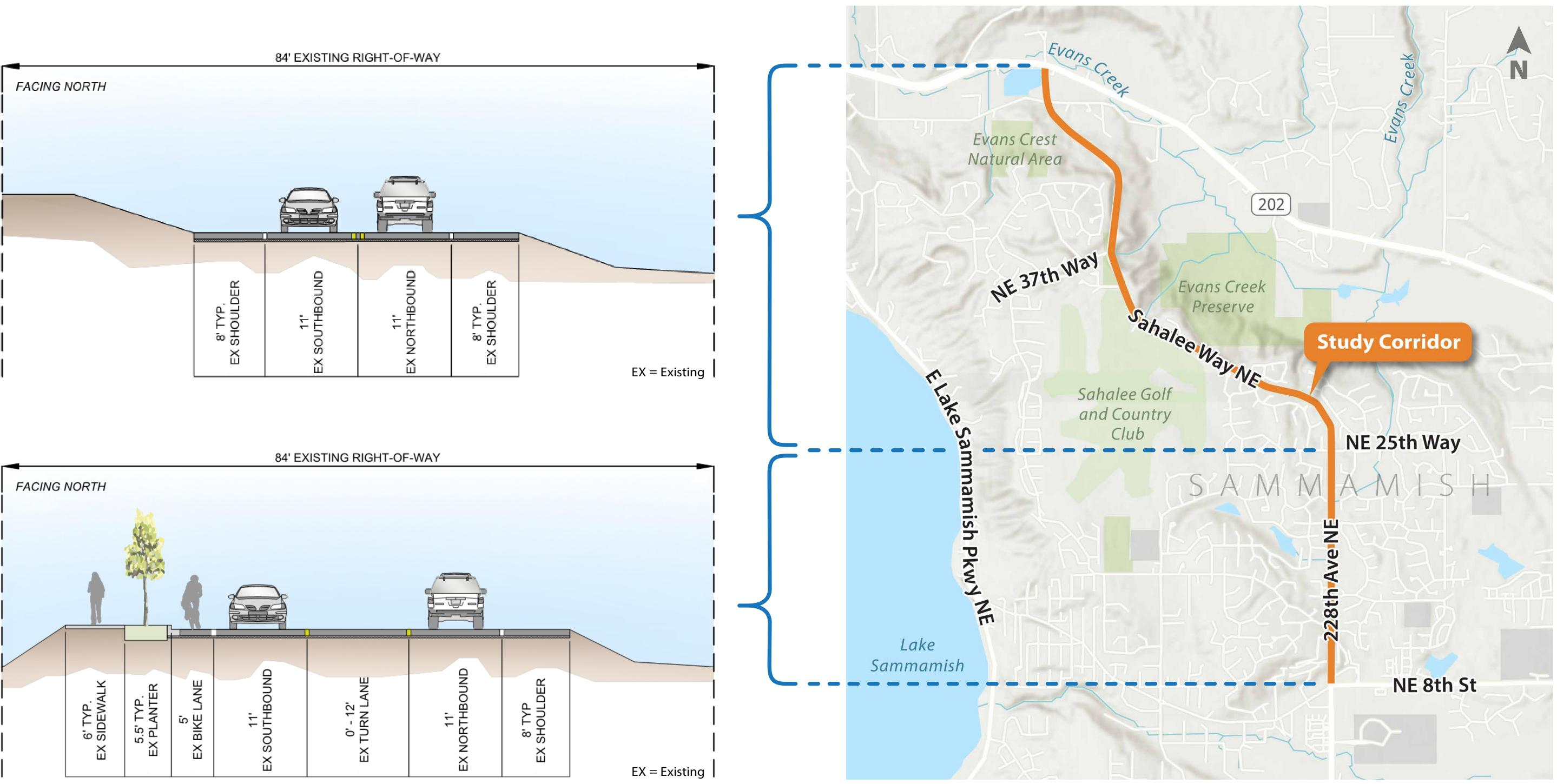
## **Existing Conditions**

### **About the Corridor**

This corridor is about 3.5 miles long and it includes signalized intersections at NE Inglewood Hill Road/NE 8th Street, NE 12th Place, NE 25th Way, NE 37th Way, and SR 202.







Sahalee Way Corridor Improvements

The posted speed limit is 45 miles per hour north of NE 14th Street and 35 miles per hour south of there.

The only marked crosswalks across 228th Avenue NE/ Sahalee Way NE are at traffic signals today.



King County Metro Route 269 uses the corridor and connects Sammamish residents to Issaguah and Redmond. Bus stops in the study area have signage but no shelters or seating.

#### As we develop and finalize the preferred concept plan, we want to hear your thoughts about the Sahalee Way corridor. Provide your feedback on the board using dots or sticky notes.

Ho the S	What modes of do you use tod the Sahalee			
	Almost never	Walk/run		
	Once or twice a week	Mobility c		
	Most days	Bicycle, sc		
	Everyday	Motor veh		
		Public trar Metro Flex		
		Other trar		
		Rideshare		
		Other (Add your thou		



Sahalee Way Corridor Improvements



of transportation day to travel along e Way corridor?

device (wheelchair, crutches, etc.)

scooter, skateboard, rollerblades

ehicle

ansit (such as King County Metro, ex, and Community Van)

ansit (such as employer shuttles)

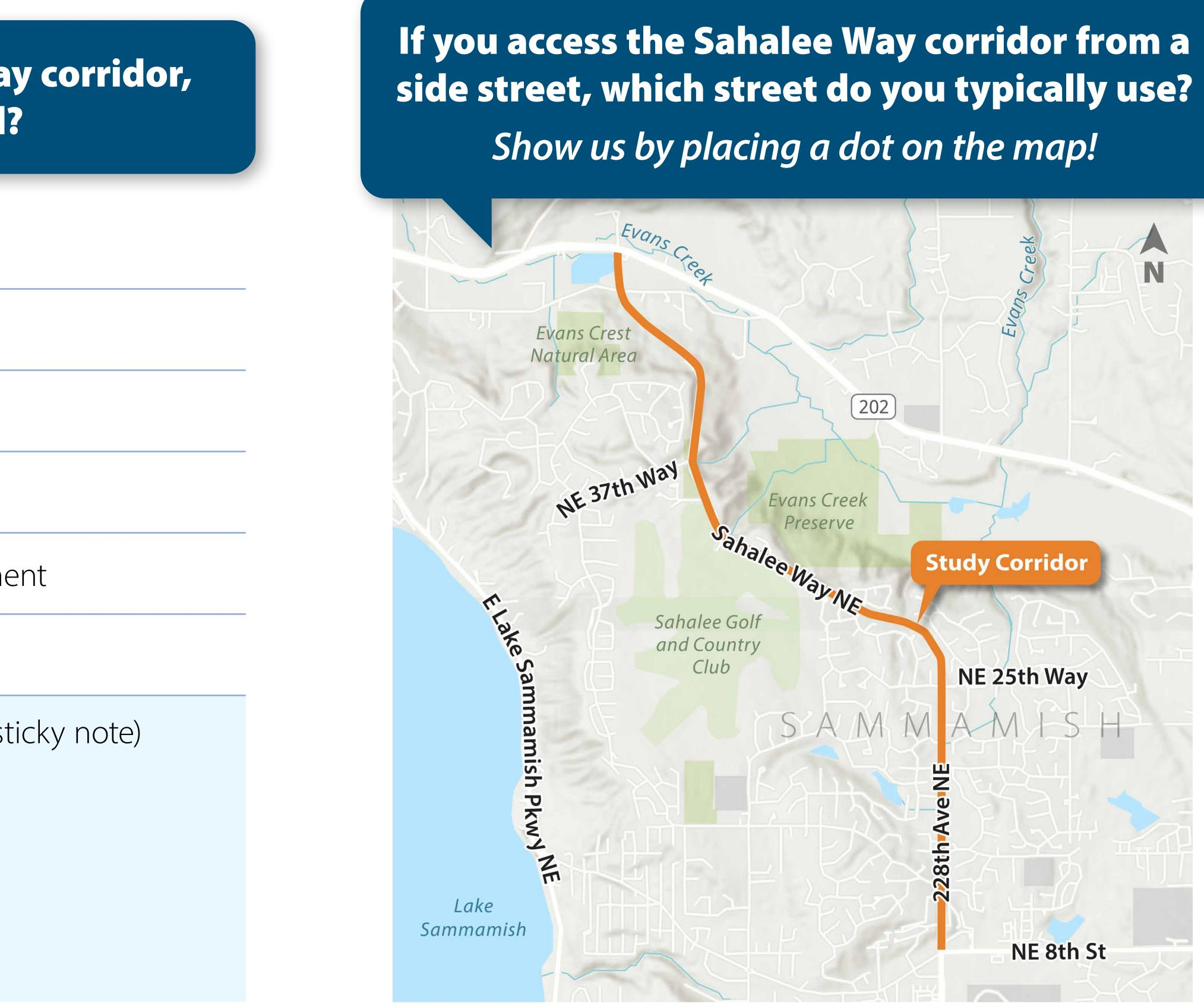
re programs (Uber/Lyft)

oughts using a sticky note)

	use the Sahalee Wa where do you travel
	Home
	Work
	School
	Parks
	Shopping or entertainme
	All of the above
Other (Ad	dd your thoughts using a st

Sahalee Way Corridor Improvements

As we develop and finalize the preferred concept plan, we want to hear your thoughts about the Sahalee Way corridor. Provide your feedback on the board using dots or sticky notes.





### As we develop and finalize the preferred concept plan, we want to hear your thoughts about the Sahalee Way corridor. Provide your feedback on the board using dots or sticky notes.

#### What are your biggest concern Sahalee Way corridor as it exi

	Long travel time for motorized ve (congestion)
	Speed of motorized vehicles
	Lack of sidewalks
	Lack of bike facilities
	Sustainability
	Limited or difficult connections to
	Overall safety for all users
Other (Ad	dd your thoughts using a sticky note

Sahalee Way Corridor Improvements

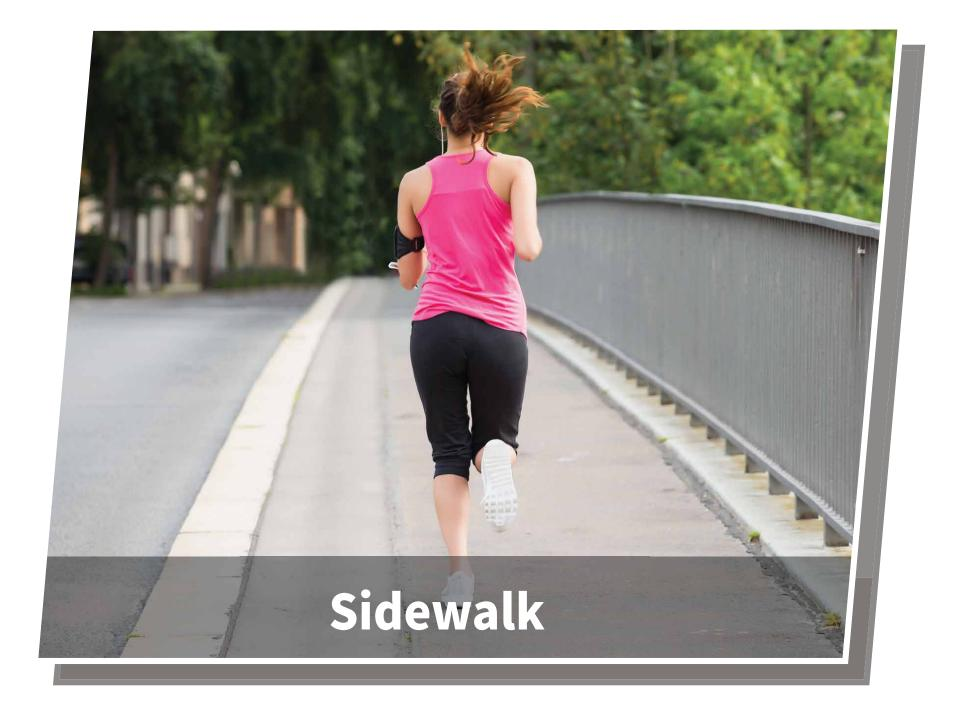
oncerns with the it exists today?	you have ar alee Way coi
for motorized vehicles	(Add your thou
zed vehicles	
S	
ities	
It connections to transit	
all users	
sing a sticky note)	



ny questions about the rridor as it exists today?

ughts using a sticky note)





Sahalee Way Corridor Improvements

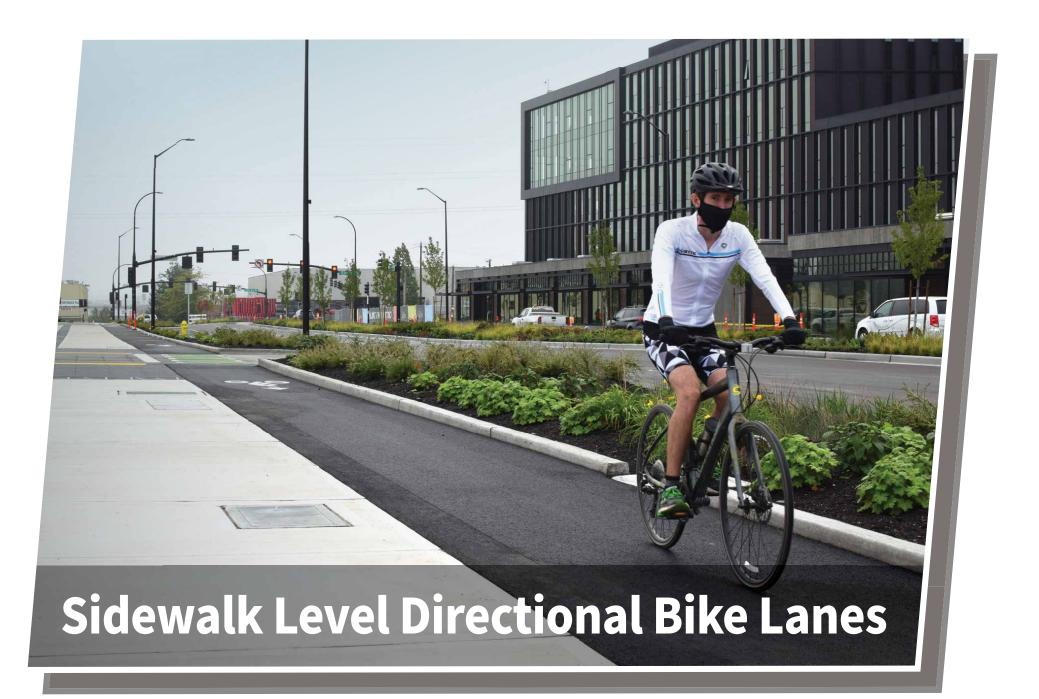


#### This project can explore several options to improve pedestrian and cyclist safety. See the visual examples of non-motorized facilities below.











#### This project can explore several options to improve pedestrian and cyclist safety. In the future, how would you feel using this facility on the Sahalee Way corridor?













Bicycle lane (in-street)

Sidewalk (restricted to pedestrial

Protected bicycle lane (physical b

Buffered bicycle lane (in-street w

Multi-purpose pathway

Sidewalk level directional bike lar

#### Sahalee Way Corridor Improvements



	l'm not c usir
an/mobility devices only)	
barrier between traffic and bike facility)	
with painted separation from traffic)	
anes	





#### As we develop and finalize the preferred concept plan, we want to hear your thoughts about the Sahalee Way corridor. Provide your feedback on the board using dots or sticky notes.

Which modes would you pref
in the future for traveling al
Sahalee Way corridor? (select al

	Walk/run
	Mobility device (wheelch
	Bicycle, scooter, skateboa
	Motor vehicle
	Public transit (such as Kin Metro Flex, and Commur
	Other transit (such as em
	Rideshare programs (Ube
Other (A	dd your thoughts using a st

Sahalee Way Corridor Improvements

fer to use long the *II that apply)* 

hair, crutches, etc.)

ard, rollerblades

ng County Metro, inity Van)

nployer shuttles)

er/Lyft)

sticky note)



Do you have any other suggestions regarding potential improvements to the Sahalee Way corridor?

#### (Add your thoughts using a sticky note)



### **How to Submit Comments**



Tell us tonight by visiting our stations and filling out a comment form

Encourage your neighbors and friends to fill out our online survey by April 26



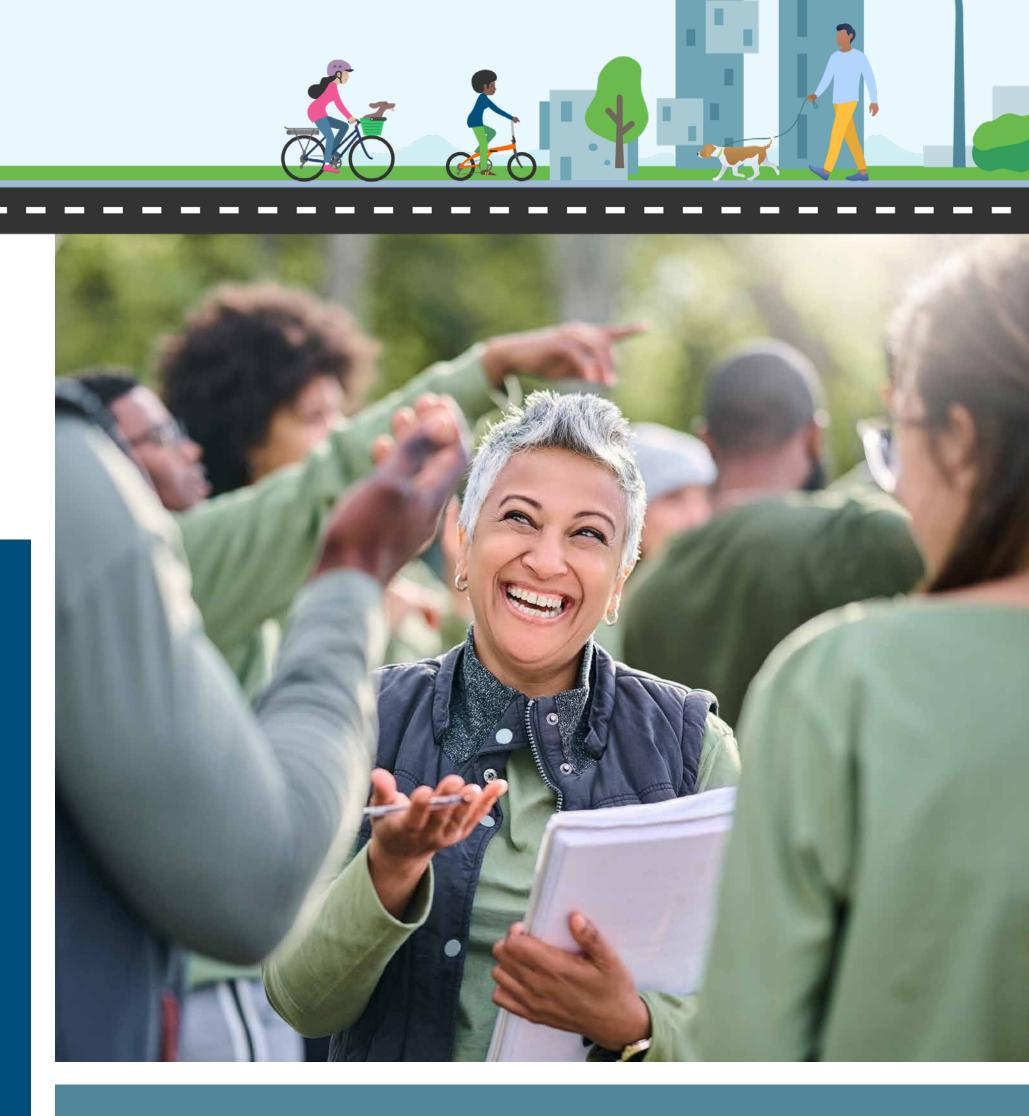
### **Stay Involved**

- Sign up for email updates  $\langle \rangle \rangle$
- Visit our project website: sammamish.us/sahalee-corridor  $\langle \rangle \rangle$
- Request a briefing for your organization  $\langle \rangle \rangle$
- Attend public meetings and provide comments  $\langle \rangle \rangle$

Sahalee Way Corridor Improvements



Contact Jed Ireland, Senior Project Engineer, at jireland@sammamish.us or (425) 295-0563





SCAN THE **QR CODE TO VISIT OUR** WEBSITE