

Sahalee Way Corridor Improvements Public Meeting

The presentation will begin at 6:10 pm











Sahalee Way Corridor Improvements Public Meeting

Jed Ireland • Senior Project Engineer
Brent Powell • Project Manager
Hernann Ambion • Public Outreach

April 24, 2024









Event Housekeeping



Room orientation

- Emergency exits
- Restrooms
- Sign-in table
- Where to learn more and comment
- Refreshments

Presentation

Agenda



- O1 Project Overview
- O2 Purpose and Need
- **03** Project Benefits
- 04 Existing Conditions
- **05** Design Solutions
- 06 Why We Need You!
- O 7 Share Your Thoughts and Questions
- OS Stay Connected

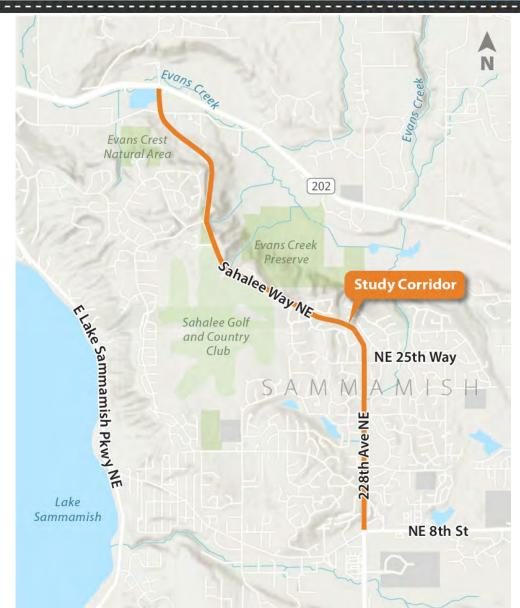


Project Overview



 The City of Sammamish is developing potential design alternatives to address non-motorized facilities and roadway improvements along 228th Avenue NE/Sahalee Way NE between NE 8th Street/NE Inglewood Hill Road and State Route (SR) 202.

The project aligns with Sammamish's climate goals, which aim to reduce single-occupancy vehicle usage and close the non-motorized infrastructure gap between Sammamish and Redmond.



Project Benefits

- Increase safety for bikes, transit riders, and pedestrians
- Upgrade the roadway, potentially including paving improvements
- Improve connections to regional trails/amenities,
 State Route 202, the Sammamish city center, and
 Redmond's upcoming light rail transit service
- Promote equitable transportation options for those without access to a personal vehicle





Purpose and Need



Purpose

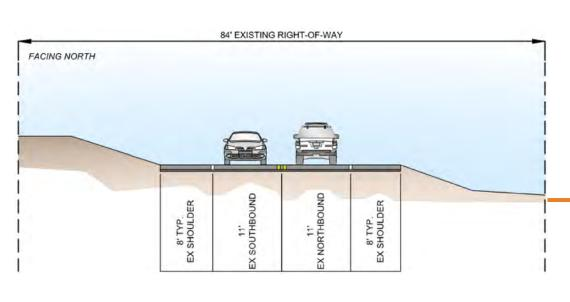
To establish the near- and long-term **vision** for the 228th Avenue NE/Sahalee Way NE corridor that is beneficial, actionable, and supported by the Sammamish City Council and public.

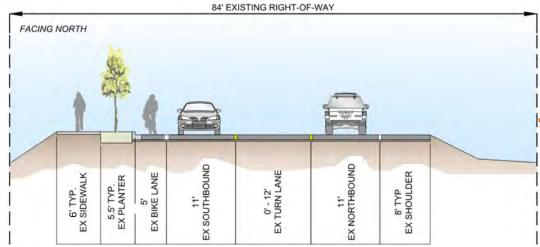
Need

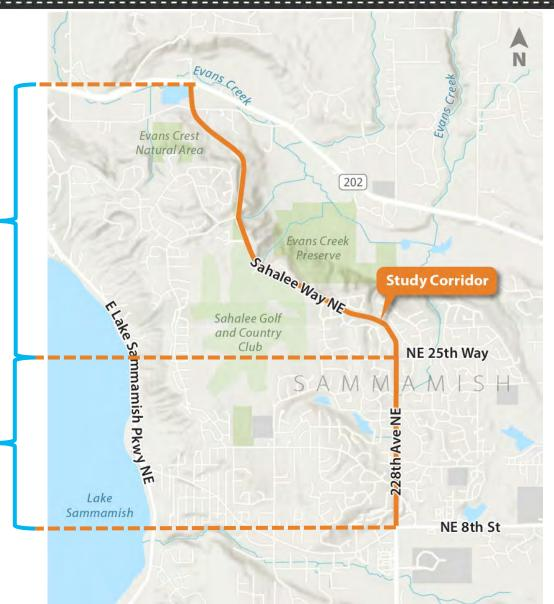
Improve 228th Avenue NE/Sahalee Way NE to **safely accommodate** pedestrians, bicyclists, and transit users in Sammamish through changes to the intersections and corridor between NE 8th Street/NE Inglewood Hill Road and the north city limit.

Existing Conditions









Design Solutions



The project can add pedestrian and cyclist safety improvements in a number of ways.

The City wants to hear from you on which options you'd like to see along the Sahalee Way corridor.



Why We Need You!



- To help the City shape the design concept
- To engage when that preferred concept is brought to City Council for construction timing and funding consideration
- To stay connected so the public is informed about project progress

Project Schedule



The project began in early 2024 and is expected to conclude in 2025. Public input is important and will help shape the final plan.

	2024													2025							
	Jan	Feb	Mar	Apr	May	Jun	Jul	Aug	Sep	Oct	Nov	Dec	Jan	Feb	Mar	Apr	May	Jun	Jul	Aug	
PUBLIC OUTREACH AND ENGAGEMENT																					
Council Briefings																					
Public Meetings and Online Survey																					
ALTERNATIVE DEVELOPMENT																					
Alternatives development/analysis																					
Select preferred alternative																					
Draft corridor plan																					
Finalize corridor plan																					

Share Your Thoughts and Questions



- Visit the interactive stations to provide your input
- Fill out a comment form
- Talk to the project team
- Spread the word! Invite your neighbors to take the online survey until April 26.
 - Visit **sammamish.us/sahalee-corridor** to learn more.

Stay Connected





Scan to learn more



Jed Ireland Senior Project Engineer jireland@sammamish.us (425) 295-0563



Sign up to receive email updates



Request a briefing for your organization



Visit the website: sammamish.us/sahalee-corridor